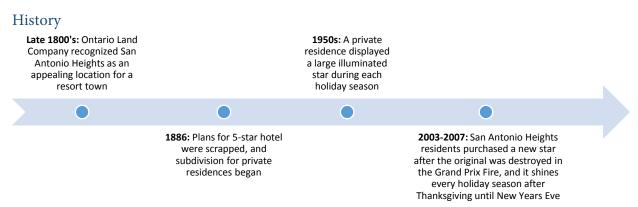


San Antonio Heights, San Bernardino County

Community Profile

Overview

The community profile is a summary of the social, cultural, economic and historic dimensions of the community. It is a gathering of objective data collected through secondary sources meant to inform and help facilitate discussion during the community meetings. The profile, together with future studies and information gathered from residents during the community meetings, will highlight essential facets and "tell the story" of the San Antonio Heights community.



In the late 1800s, The Ontario Land Company recognized the San Antonio Heights area as an appealing location for a resort town, where water was easily available from sources already being developed. The original plans called for a five-star resort hotel at the center of the mesa and an electric railway from the Southern Pacific line at the foot of Euclid Avenue up the center to the mountains. Neither of these plans ever came to fruition, but the mesa area was laid out with the well-known curvilinear street system in 1886. Subdivision and land sales began that year, and continued into the following years.

Beginning in the 1950's, a private residence directly north of Euclid Avenue in San Antonio Heights displayed an enormous five-point star strung with lights during each holiday season. The San Antonio Heights Association made sure the star was lit when the property went into foreclosure. The Star also shone bright following the September 11, 2001 attacks and was lit as the Grand Prix fire burnt the Star and residence. The residents of San Antonio heights joined together to purchase a better and brighter star to feature in December 2003 that shines every holiday season. *Source(s): coopermuseum.org, insidesocal.com, latimes.com, Wikipedia.org*

Location & Geography

San Antonio Heights is located in the southeast corner of San Bernardino County along the border between Los Angeles County and San Bernardino County. The community is situated in the foothills of Angeles National Forest north of Upland.

Figure 1: Area Map



0 10 20 30 40 Miles

May 2019

1



Key Census Data

Category	San Antonio Heights		San Bernardino County		California		United States		
	Number	% of Total	Number	% of Total	Number	% of Total	Number	% of Total	
Population									
Total Population	3,396		2,078,586		38,066,920		314,107,084		
2020 Population Forecast	3,454 (+	54 (+1.7%) 2,227,066 (+7		(+7.1%)	40,619,346 (+6.7%)		334,503,000 (+6.5%)		
Total Households	1,2	1,208		607,604		12,617,280		116,211,092	
Average Household Size	2.	8	3.34		2.95		2.63		
Median Age	47	.4	32.2		35.6		37.4		
Education									
High School Diploma	387	15.7%	330,613	26.3%	5,153,257	20.7%	58,440,600	27.95%	
Education Past High School	824	33.4%	417,953	33.3%	7,400,714	29.8%	60,821,634	29.1%	
Bachelor Degree or Higher	890	36.0%	336,315	26.8%	7,708,909	31.0%	61,206,147	29.3%	
Housing		-							
Total Dwelling Units	1,249	n/a	703,737	n/a	13,781,929	n/a	132,741,033	n/a	
Homeowner Occupied Units	985	78.9%	370,032	52.58%	6,908,925	50.1%	74,787,460	56.3%	
Renter Occupied Units	224	17.9%	237,572	33.76%	5,708,355	41.4%	41,423,632	32.2%	
Vacancy*	41	3.3%	96,133	13.7%	1,164,649	8.5%	16,529,941	12.5%	
Median Year Structure Built	1970	n/a	1976	n/a	1974	n/a	1976	n/a	
Income		-							
Median Household Income	\$100,725	n/a	\$54,100	n/a	\$61,489	n/a	\$53,482	n/a	
Persons Below Poverty Level	27	1.1%	199,451	12.7%	3,354,518	11.2%	26,235,361	10.6%	
Employed	1,602	94.6%	812,707	86.1%	16,890,442	89.0%	143,435,233	90.2%	
Unemployed	91	5.4%	131,293	13.9%	2,084,564	12.3%	14,504,781	9.2%	
Note: N/A indicates that the data is not available	ailable; n/a indi	cates that th	e category is no	t applicable					
*This figure may include seasonal househo	lds								

Table 1: Key Census Data

Sources: 2014 American Community Survey 5-Year Estimates and ESRI

Community Structure (Physical

Characteristics)

Housing: The San Antonio Heights community consists primarily of large one to two story homes on small lots that typically range from 10,000 square feet minimum to 14,000 square foot minimum. The homes are set back from the street with driveways leading up to them. The community follows a traditional suburban form and has many cul-de-sacs and dead end streets. Near the north of the community there are two small districts of larger residential lots.

<u>Commercial</u>: There is limited commercial near the intersection of Euclid Ave and 24th Street. This commercial area consists of a senior living facility

San Antonio Heights, San Bernardino County Community Profile that is a wide two-story building, a few churches, a 2story office building and some other minor uses.

<u>**Transportation:**</u> The major roadways in this community are 24th Street and N Mountain Ave. Both are paved two-lane roads when they run through the community. Both 24th Street and N Mountain Ave has some pedestrian facilities along one side of the road. Neither have bicycle facilities. All roads within this community are county maintained. Local roads are paved with limited pedestrian facilities. Average Daily Trips (ADT) were measured at different intersections throughout the community, with the results ranging from 1,098 to 2,753 cars per day. This



falls well below the threshold for these areas, which range from 14,600 to 31,100 cards per day. Sources: Google Earth, County of San Bernardino Zoning Map, Fehr & Peers, San Bernardino Countywide Plan Transportation Existing Conditions Report, January 2016

Community Amenities

Hospitals: There are no hospitals located within the plan area. The closest hospital is the San Antonio Regional Hospital (approximately 4.8 miles away) located in Upland, CA. There is also a Dignity Health Urgent Care in Fontana, CA (approximately 11.6 miles away). There are various other medical services and centers located once you leave the mountainous areas via Lytle Creek Road. There are also several medical centers, including the Pomona Valley Hospital Medical Center and the Rancho San Antonio Medical Center located within 10 miles from San Antonio Heights.

<u>Schools</u>: There are no schools located within the San Antonio Heights Community Plan area. There are numerous schools of all different levels located in the incorporated cities directly adjacent to the community plan area, including ones located in Upland and Rancho Cucamonga. These are less than five miles from San Antonio Heights.

Fire Protection: San Antonio Heights is served by the San Bernardino County Fire Station #12 located at 2413 Euclid Ave in Upland, CA. Response times from this station to the San Antonio Heights community plan area are approximately 4-6 minutes.

Police Protection: The plan area is served by the Fontana Branch of the San Bernardino County Sheriff's Department. The station is located approximately 17.6 miles from San Antonio Heights (approximately 30 minutes). *Source: Google Maps, CAL FIRE and Sheriff Department, Wikipedia*

Community Development Organizations

San Antonio Heights has several recognized community groups that are available to residents, as well as numerous other options in adjacent cities. Community groups within San Antonio Heights include:

• San Antonio Heights Community Emergency Response Team and Fire Safety Council

• First Baptist Church of San Antonio Heights Source: http://www.guidestar.org/SearchResults.aspx

Code Enforcement

Common issues that are noted within the community include:

<u>Residential Issues</u>: Construction without permits, non-permitted redirection of rain water resulting in drainage related complaint cases.

<u>Commercial Issues</u>: Illegal land uses- wedding/event venues.

Source: San Bernardino County Sheriff's Department

Retail Services

The 2016 ESRI Community Analyst Report showed that San Antonio Heights has approximately 69 businesses, in ten business categories. The majority of businesses are oriented toward services (36%) and construction (25%).

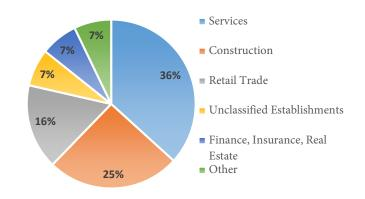


Figure 2: Retail Services Source: ESRI




San Antonio Heights, San Bernardino County

Community Profile

Overview

The community profile is a summary of the social, cultural, economic and historic dimensions of the community. It is a gathering of objective data collected through secondary sources meant to inform and help facilitate discussion during the community meetings. The profile, together with future studies and information gathered from residents during the community meetings, will highlight essential facets and "tell the story" of the San Antonio Heights community.



In the late 1800s, The Ontario Land Company recognized the San Antonio Heights area as an appealing location for a resort town, where water was easily available from sources already being developed. The original plans called for a five-star resort hotel at the center of the mesa and an electric railway from the Southern Pacific line at the foot of Euclid Avenue up the center to the mountains. Neither of these plans ever came to fruition, but the mesa area was laid out with the well-known curvilinear street system in 1886. Subdivision and land sales began that year, and continued into the following years.

Beginning in the 1950's, a private residence directly north of Euclid Avenue in San Antonio Heights displayed an enormous five-point star strung with lights during each holiday season. The San Antonio Heights Association made sure the star was lit when the property went into foreclosure. The Star also shone bright following the September 11, 2001 attacks and was lit as the Grand Prix fire burnt the Star and residence. The residents of San Antonio heights joined together to purchase a better and brighter star to feature in December 2003 that shines every holiday season. *Source(s): coopermuseum.org, insidesocal.com, latimes.com, Wikipedia.org*

Location & Geography

San Antonio Heights is located in the southeast corner of San Bernardino County along the border between Los Angeles County and San Bernardino County. The community is situated in the foothills of Angeles National Forest north of Upland.

Figure 1: Area Map



0 10 20 30 40 Miles

May 2019

1



Key Census Data

Category	San Antonio Heights		San Bernardino County		California		United States		
	Number	% of Total	Number	% of Total	Number	% of Total	Number	% of Total	
Population									
Total Population	3,396		2,078,586		38,066,920		314,107,084		
2020 Population Forecast	3,454 (+	54 (+1.7%) 2,227,066 (+7		(+7.1%)	40,619,346 (+6.7%)		334,503,000 (+6.5%)		
Total Households	1,2	1,208		607,604		12,617,280		116,211,092	
Average Household Size	2.	8	3.34		2.95		2.63		
Median Age	47	.4	32.2		35.6		37.4		
Education									
High School Diploma	387	15.7%	330,613	26.3%	5,153,257	20.7%	58,440,600	27.95%	
Education Past High School	824	33.4%	417,953	33.3%	7,400,714	29.8%	60,821,634	29.1%	
Bachelor Degree or Higher	890	36.0%	336,315	26.8%	7,708,909	31.0%	61,206,147	29.3%	
Housing		-							
Total Dwelling Units	1,249	n/a	703,737	n/a	13,781,929	n/a	132,741,033	n/a	
Homeowner Occupied Units	985	78.9%	370,032	52.58%	6,908,925	50.1%	74,787,460	56.3%	
Renter Occupied Units	224	17.9%	237,572	33.76%	5,708,355	41.4%	41,423,632	32.2%	
Vacancy*	41	3.3%	96,133	13.7%	1,164,649	8.5%	16,529,941	12.5%	
Median Year Structure Built	1970	n/a	1976	n/a	1974	n/a	1976	n/a	
Income		-							
Median Household Income	\$100,725	n/a	\$54,100	n/a	\$61,489	n/a	\$53,482	n/a	
Persons Below Poverty Level	27	1.1%	199,451	12.7%	3,354,518	11.2%	26,235,361	10.6%	
Employed	1,602	94.6%	812,707	86.1%	16,890,442	89.0%	143,435,233	90.2%	
Unemployed	91	5.4%	131,293	13.9%	2,084,564	12.3%	14,504,781	9.2%	
Note: N/A indicates that the data is not available	ailable; n/a indi	cates that th	e category is no	t applicable					
*This figure may include seasonal househo	lds								

Table 1: Key Census Data

Sources: 2014 American Community Survey 5-Year Estimates and ESRI

Community Structure (Physical

Characteristics)

Housing: The San Antonio Heights community consists primarily of large one to two story homes on small lots that typically range from 10,000 square feet minimum to 14,000 square foot minimum. The homes are set back from the street with driveways leading up to them. The community follows a traditional suburban form and has many cul-de-sacs and dead end streets. Near the north of the community there are two small districts of larger residential lots.

<u>Commercial</u>: There is limited commercial near the intersection of Euclid Ave and 24th Street. This commercial area consists of a senior living facility

San Antonio Heights, San Bernardino County Community Profile that is a wide two-story building, a few churches, a 2story office building and some other minor uses.

<u>**Transportation:**</u> The major roadways in this community are 24th Street and N Mountain Ave. Both are paved two-lane roads when they run through the community. Both 24th Street and N Mountain Ave has some pedestrian facilities along one side of the road. Neither have bicycle facilities. All roads within this community are county maintained. Local roads are paved with limited pedestrian facilities. Average Daily Trips (ADT) were measured at different intersections throughout the community, with the results ranging from 1,098 to 2,753 cars per day. This



falls well below the threshold for these areas, which range from 14,600 to 31,100 cards per day. Sources: Google Earth, County of San Bernardino Zoning Map, Fehr & Peers, San Bernardino Countywide Plan Transportation Existing Conditions Report, January 2016

Community Amenities

Hospitals: There are no hospitals located within the plan area. The closest hospital is the San Antonio Regional Hospital (approximately 4.8 miles away) located in Upland, CA. There is also a Dignity Health Urgent Care in Fontana, CA (approximately 11.6 miles away). There are various other medical services and centers located once you leave the mountainous areas via Lytle Creek Road. There are also several medical centers, including the Pomona Valley Hospital Medical Center and the Rancho San Antonio Medical Center located within 10 miles from San Antonio Heights.

<u>Schools</u>: There are no schools located within the San Antonio Heights Community Plan area. There are numerous schools of all different levels located in the incorporated cities directly adjacent to the community plan area, including ones located in Upland and Rancho Cucamonga. These are less than five miles from San Antonio Heights.

Fire Protection: San Antonio Heights is served by the San Bernardino County Fire Station #12 located at 2413 Euclid Ave in Upland, CA. Response times from this station to the San Antonio Heights community plan area are approximately 4-6 minutes.

Police Protection: The plan area is served by the Fontana Branch of the San Bernardino County Sheriff's Department. The station is located approximately 17.6 miles from San Antonio Heights (approximately 30 minutes). *Source: Google Maps, CAL FIRE and Sheriff Department, Wikipedia*

Community Development Organizations

San Antonio Heights has several recognized community groups that are available to residents, as well as numerous other options in adjacent cities. Community groups within San Antonio Heights include:

• San Antonio Heights Community Emergency Response Team and Fire Safety Council

• First Baptist Church of San Antonio Heights Source: http://www.guidestar.org/SearchResults.aspx

Code Enforcement

Common issues that are noted within the community include:

<u>Residential Issues</u>: Construction without permits, non-permitted redirection of rain water resulting in drainage related complaint cases.

<u>Commercial Issues</u>: Illegal land uses- wedding/event venues.

Source: San Bernardino County Sheriff's Department

Retail Services

The 2016 ESRI Community Analyst Report showed that San Antonio Heights has approximately 69 businesses, in ten business categories. The majority of businesses are oriented toward services (36%) and construction (25%).




Figure 2: Retail Services Source: ESRI



Community Events

The community of San Antonio Heights is mostly made up of residential uses and is directly adjacent to the cities of Upland and Rancho Cucamonga. As it is fairly small, there are only a few publicized events put on by the San Antonio Heights Association, though residents have plenty of other events in neighboring cities. Examples of the types of events put on by the San Antonio Heights Association include:

- Community Pancake Breakfast (May)
- Steakfest (September)
- Holiday Sing-a-long (Christmas Eve)
- Produce Exchange
- SAHA Board Meeting

Source: sanantonioheights.tripod.com, Wikipedia

Public Health

<u>Chronic Disease</u>: Due to the size of the San Antonio Heights community, there is insufficient data available to determine the rate of chronic disease hospitalization and rate of emergency room visits. The leading causes of death in 2012 was heart disease and cancer.

Source(s): Healthy San Bernardino County

<u>Air Quality:</u> Table 2 below shows the air quality near San Antonio Heights, measured at the Upland monitoring site, in terms of the number of days that area exceeded the federal standards for pollutants (exceedance days). The table shows that the monitoring site near San Antonio Heights had fewer exceedance days for each pollutant than that of the overall South Coast Air Basin, in which San Antonio Heights is located.

Air pollution is one of the contributing factors linked to the development of chronic diseases such as stroke, heart disease, lung cancer, and respiratory diseases. By reducing levels of ambient pollution (outdoor air pollution), communities can lessen the impact that it has on resident's health.

Source(s): California Air Resources Board

	Uplar	nd Monitorin	ıg Site	South Coast Air Basin			
	2012	2013	2014	2012	2013	2014	
Ozone Federal 8-hour standard	45	27	42	111	88	92	
Course Particulate Matter (PM ₁₀) Federal 24-hour standard	0	*	1.0	0	2	1	
Fine Particulate Matter (PM _{2.5}) Federal 24-hour standard	*	*	*	17	13	15	

Table 2: Air Quality Exceedance Days

Source: California Air Resources Board

* Indicates insufficient data

Modified Food Index: The Modified Food Index maps the availability of healthy food in a census tract. The lower the score, the less available healthy options are in the area.



The entire community area of San Antonio Heights ranks within the lowest category for food access, meaning that there is access to less than 5 healthy food outlets within that area. Lower scores indicate that these areas contain many convenience stores and fast food restaurants compared to the number of healthy food markets. *Source(s): Modified Retail Food Environment Index Score Map*

Community Engagement Summary

As a part of the Community Plans Continuum process, community members from San Antonio Heights were invited to participate in two community workshops. The first workshop, titled "What We Value", took place on September 15th, 2016 from 6:00 – 8:30pm at the Life Bible Fellowship Church. This workshop was attended by 14 community members. Workshop participants performed a SWOT analysis to identify strengths, weaknesses, opportunities, and threats within the community. Following that exercise, participants used that information to share what they valued about the community (Values) and what they want to see the community become in the future (Aspirations). Lastly, workshop participants worked on forming the draft focus and action statements that form the backbone of the community plan.

The second workshop, titled "Our Roadmap to Making it Happen", took place on November 10th, 2016 from 6:00 – 8:30pm at the Life Bible Fellowship Church. This workshop was attended by 27 community members. The purpose of this workshop was to continue to develop the draft focus and action statements created in workshop #1. The project team provided word for word summaries of the SWOT and Values and Aspirations exercises to use during the goal setting process. The workshop was primarily used to help prioritize the focus statements developed in the previous workshop while also identifying possible champions for each effort.

Information was also made available on project websites made specifically for each community. This information included:

- Background materials on the project
- Materials developed for each workshop
- Summaries of the information collected from past workshops
- Surveys developed to follow the process of each meeting and allow for further input

Community Identified Issues

SWOT Analysis

This section contains the results of the SWOT analysis conducted during the first workshop. A SWOT exercise stands for strengths, weaknesses, opportunities, and threats and is used to help gain insight into the community through local knowledge. In the first part, participants identify their communities' biggest strengths, such as community assets like a library or community center, along with their biggest weaknesses, which could be a lack of open space or high rates of internal crime. Next, workshop participants looked at opportunities that the community could take advantage of as part of the community plans process. This builds off of what was identified in the strengths and weaknesses portion. Lastly, participants identify external threats to the community. These are generally concerns that are outside of the control of community members, such as natural disasters or changes in economic conditions. This information was then compiled and used throughout the rest of the community plans process to inform the values and aspirations exercises conducted at workshop #1, as well as the focus and actions statements.



COUNTYWIDE PLAN San Antonio Heights Community Plan

Strengths

- Community association for governance
- Close knit community
- Good support, Sheriff and Fire
- Rural Environment
- No sidewalks
- Eclectic individual character
- The People
- Not lots of cars or traffic more causal lifestyle
- Sense of community
- Remote feel
- Feel of community
- Quiet
- Close to rural area
- Lack of development
- Self-governing
- Produce exchange
- The people
- Privacy
- Produce exchange
- Caring community
- Large lots
- Walkable
- Fire Department and EMT's in Heights
- Trees
- Wildlife
- Feeling of country
- Community is maintained by residence
- Unique homes
- Citizens on patrol
- Own water company
- Quiet on the streets
- Natural beauty of San Antonio Heights
- More of an opportunity to associate with neighbors
- Smaller non incorporated community
- Excellent social activities for multiple generations
- More 'rural' than the areas around the Heights
- Privacy
- Most people love to live here take pride in our community

- Large lots
- Safe
- Strong community
- It's quiet here
- We communicate with our residents <u>involved</u>

Weaknesses

- Transient population
- graffiti
- In emergencies have our fires personnel / No assistance during last fire
- Traffic control
- Water
- I am again(st) San Bern vision
- Indirect/remove representation [sic]
- Lack of police and fire protection
- San Bern needs to become fiscal responsible
- Streets
- Robberies mail theft
- No more grant \$
- Number of children
- Older community
- Lack of sidewalks
- Police response
- We need more law enforcement
- Fire ever present danger
- Lack of participation/involvement in community events
- Crime has been up

Opportunities

- Walking
- Hiking
- Animals are ok horses, etc.
- Minimum lot sizes
- Grocery store
- Hiking or walking group
- Children's play area
- Community park
- Community garden
- To enlarge our law enforcement coverage well needed substation to cover Mt. Baldy and Heights. 24 hour coverage
- Do nothing, no plan needed

San Antonio Heights, San Bernardino County Community Profile



COUNTYWIDE PLAN San Antonio Heights Community Plan

Opportunities (continued)

- Open canyon to trails access
- Remain single-family housing

Threats

- Flood/fire
- City control
- City changes and rules in County
- Water company control by others
- Water control
- External threat = County
- Conservation
- Changing character of San Antonio Heights
- Bikes/walkable communities
- Transit oriented development
- Smart growth
- Sustainability
- Upland wanting to annexation
- Flooding
- Wildfires
- Increased costs
- External control

- Development
- Fire
- Lot splits
- Higher density
- County CEO
- Break ins
- Mail theft
- Youth using some of the streets as lover's lane
- Not becoming part of Upland
- Annexation so that Upland can accrue our property taxes
- Large, noisy parties unpermitted
- Federal, State, County, Regional Plans for San Antonio Heights
- Over development
- People up here trying to make money from the land instead of appreciating it
- Reduced water allotment
- Freeway bring more crime